
ASH FORK WATER MAIN



Navapai County CDBG



Ash Fork is located along the I-40 on the top (north) part of Yavapai County



Ash Fork is on the longest original, uninterrupted stretch of Route 66 still in existence (9.6 miles)

CDBG & Project Elements

- Special Survey
- Environmental Review
- Engineering
- Construction Procurement (2 bid processes, resulting in two primary contractors)
- Labor Standards
- Final Inspections & Testing
- Closeout and Monitoring



Welcome to Ash Fork!





Ash Fork was established in 1882



Water Tanks – South side of I-40

Reasons for the Project

- Redundant Critical Infrastructure
- Economic Growth (Pilot, Family Dollar)
- Make Inadequate System Adequate (school, and others needed individual storage tanks)
- Fire Water Availability
- Core System with Extension Capabilities



The means....



Vacuum truck looking for gas lines

DAY ONE



Kinder Morgan helps out



The starting point



Down the hill 1,000 feet





Under 4 high-pressure gas lines



Specialized Services - Hard Core Boring Directional Drilling







The drilling process



Pulling the casing pipe under the interstate

Project Accomplishments

 Looped Main Line System (two main lines enter town on opposite ends)

Standpipe Flow increased from 84 to 97 gpm

 Sufficient water for commercial development without special provisions

Other Ash Fork Projects













Thank you ADOH!